

IHO Inter-Regional Coordinating Committee Crowdsourced Bathymetry Working Group

October 9, 2015

Lisa A. Taylor Chair, CSBWG Director, IHO DCDB

First IHO CSBWG Meeting

- Clarity on:
 - Why the group exists
 - How we will work together
 - What we will do
- Break out sessions:
 - Hardware & Uncertainty
 - Collection Methods & Data Formats/Metadata
- Identified issues for further discussion and action



Vision:

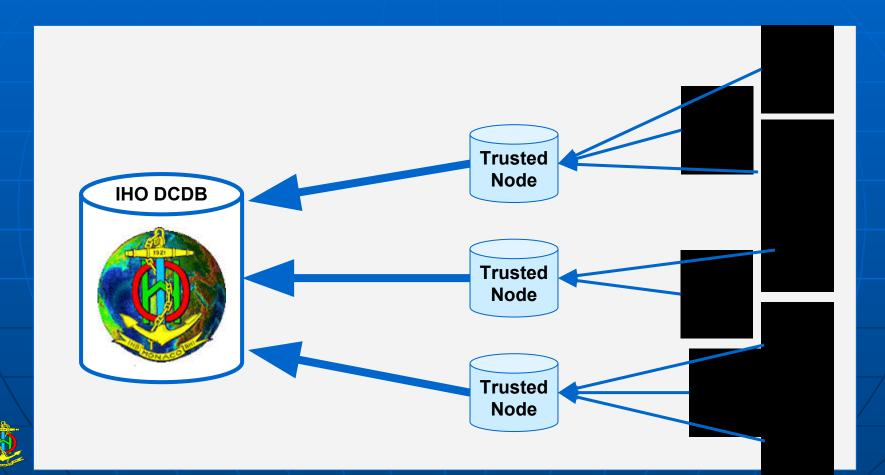
The floor of our oceans and seas revealed

Mission:

Empower mariners to map the gaps



Collection Model: Trusted Node



Pilot Project: IHO

 IHO, Professional Yachting Association, IHO DCDB, Sea-ID

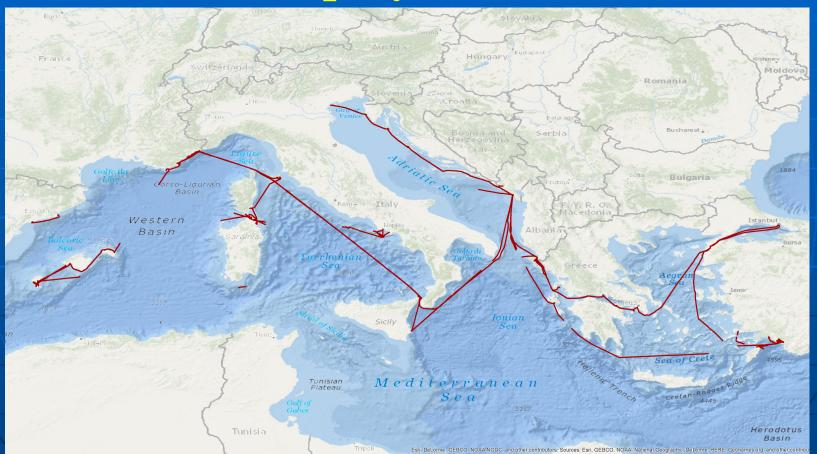


 Test data: Tracklines from the Association of Arctic Expedition Cruise Operators (AECO)






IHO Pilot Superyacht Tracklines





IHO DCDB Infrastructure Enhancement

 Allow automated upload, display, description, discovery and delivery of CSB data





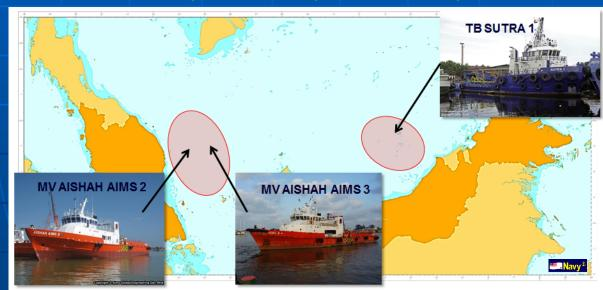
Pilot Project: Malaysia

GEBCO Scholars Data Assessment Pilot Project:

 Nippon Foundation GEBCO alumni from the National Hydrographic Centre of the Royal Malaysian Navy, SeaID,

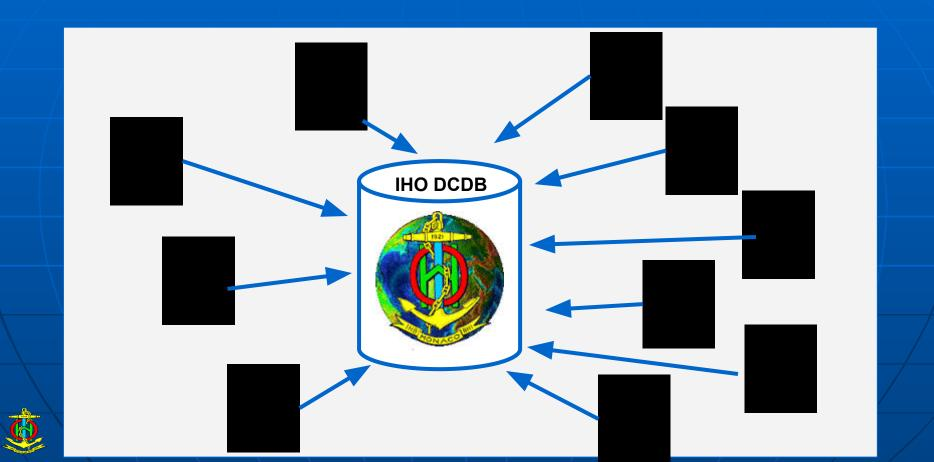
IHO DCDB

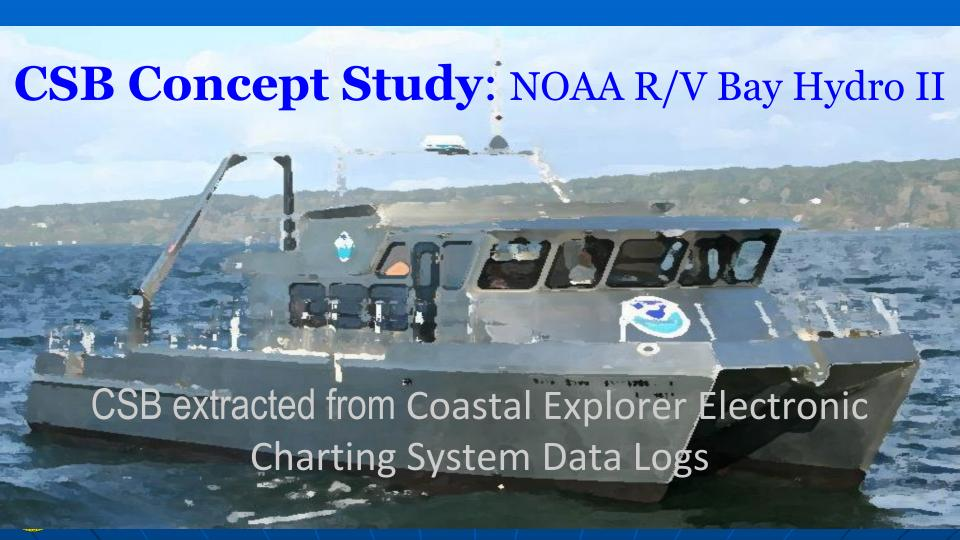
Three vessels



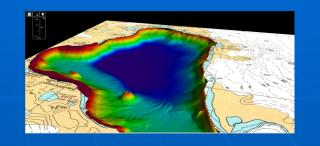


Collection Model: Individual Contributors





Next Steps



- Schedule next meeting date & location
- Intersessional virtual meetings to progress the IHO CSB policy document
- Expand CSB pilot projects
- Continued ingest CSB pilot project data into IHO DCDB
- DCDB infrastructure & interface enhancement to accommodate CSB data

